Municipality of the District of Shelburne, Recreation and Parks Dept. 136 Hammond St. • P.O. Box 280 • Shelburne, NS • B0T1W0

@MuniRecPark

Aluedaedi miliyle

@MunicipalityofShelburneRecreation



902-875-3544 ext. 225

so.enrucipalityofshelburne.ca

Director of Recreation and Parks:

We rely on you to help us and support the quality of our facilities! Report your observations and contribute to an exceptional outdoor experience

or hazards.


Please contact the Municipality of the District of Shelburne if you notice any vandalism, damages,

Jordan Falls was established on abundant timber and fish resources. The Jordan River Trail passes through rich forest before crossing salt water marsh with opportunities for bird watching, and then across Jordan River. The trail is flat and easy on the feet, winding to a sturdy bridge that opens up to scenes of the flowing river into lush green and auburn grasses stretching along the Jordan riverside. Trees to look out for include speckled elder, wild rose, mountain ash, red maple, birch, tamarack, locust trees, and white pine.

Length: 2.6 kilometres (one way)
Duration: 30-35 minutes (one way)
Uses: walking, cycling
Trailhead: N 43°47, W 65°14.052'



Gordan River Irail



hosts views of rapids upstream, and out to Shelburne Harbour downstream, with white water for canoeing and kayaking. The trail passes over the Roseway River through mixed hardwood and softwood forest. Large and interestingly shaped granite boulders are scattered along the trail, including the 'Chesterfield boulder' - a boulder conveniently shaped as a sitting couch. The 'Scotia Grey' granite (375 million-year-old Monzogranite) was quarried between 1890 and 1960 and sent as far as Halifax and Europe.

the Falls Lane bridge over the Roseway River, the trail

Park with the 2.4km Town of Shelburne trail. From

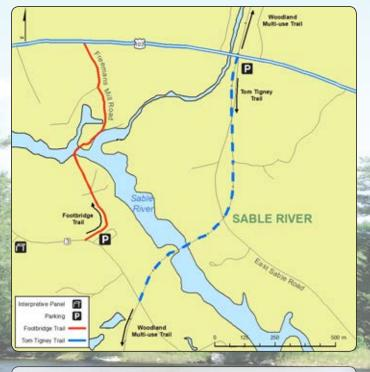
The Roseway River Trail links the Islands Provincial

Length: 700 metres (one way)
Duration: 10 minutes (one way)
Uses: walking, cycling
Trailhead: N 43°46.295' W 65°20.166'



Rosemay River Isail


Jootbridge Irail



Length: 800 metres (one way)
Duration: 10 minutes (one way)
Uses: walking
Trailhead: N 43°50.160′ W65°03.567′

The Footbridge Trail offers a unique experience, containing one of the oldest pedestrian suspension bridges in Nova Scotia. The Footbridge extends over Sable River, exposing beautiful river shores and flourishing plant life. Trees to look out for include apple, hemlock, tamarack, spruces, hawthorn, and oak. The Footbridge Trail passes by the old Sable River school house (now the Fire Hall), and connects West Sable with East Sable. The community was settled in 1784 and was an active lumber centre by the early 20th century, with up to 13 operating mills.










Length: 1.2 kilometres (one way)
Duration: 15 minutes (one way)
Uses: walking, cycling, ATVs
Trailhead: N 43°49.939' W 65°03.396'
(Sable River Side)
N 43°50.462' W 65°03.121'
(Hwy 103 Side)


The Tom Tigney Trail winds through an attractive forest and includes a bridge that crosses over Sable River. Once a railway line, this trail has linked the communities along the Sable River for over 100 years. Today, the trail provides a great place for walking, biking, cross-country skiing, snowshoeing, geocaching, or ATVing. The trail connects with the Woodland Multi-Use Trail on both ends.











Trail Etiquette

It is expected that all trail users follow common rules of courtesy and respect.

Respect private property.

Stay on the trails at all times.

Keep pets leashed.

Beware of traffic where trails cross roads.

Be aware of other trail users, especially cyclists or motorists (if applicable).

Stick to the right side of the trail when others are walking towards you, unless you are passing other trail users.



MUNICIPALITY OF SHELBURNE LOWER OHIO SABLE RIVER JORDAN FALLS EAST & SHELBURNE SABLE RIVER **EAST JORDAN** JORDAN! BAY SANDY CLYDE RIVER GUNNING COVE WEST HEAD Interpretive Panel Trail Head Park ROUND Waterbody BAY 18 km

Welkum Park

Welkum Park is a Municipal day-use park located on Welshtown Lake. The park features a sandy beach, playground with an accessible swing, unsupervised freshwater swimming, a floating dock, picnic area with three gazebos, change rooms, and washrooms.

Welkum Park is located 15 minutes from Shelburne. From Exit 26 on Highway 103, travel up the Ohio Road (Hwy 203), turn left onto the Welshtown Road at the Lower Ohio Union Church, turn right onto the Upper Clyde Road and travel 0.5 km until you see the Welkum Park sign at 8946 Upper Clyde Road.



Interpretive Sites & Look Offs

Five of the seven sites offer scenic Look Offs. Each Interpretive Site includes a safe, level, gravelled area for parking, a covered picnic table, a waste separation station, and interpretive signage to highlight the various points of interest.

Locations:

*Look Off

District #1 at 13 Quinns Road, Clyde River
District #2 at 1623 Shore Road*, Gunning Cove
District #3 at 1584 Sandy Point Road*
District #4 at 35 Doreys Bridge Road*, Ohio
District #5 at 146 Hayden's Road, Jordan Falls
District #6 at 611 West Green Harbour Road*
District #7 at 140 Hwy 3 Sable River*







Welkum Park Playground



Jordan Youth Park Play Area

Jordan Youth Park

Jordan Youth Park is located in Jordan Falls by Exit 24 on Highway 103, near the bridge that crosses Jordan River. It is a park and playground that includes climbing bars, a slide, swings, a basketball hoop, and several picnic areas.

